

# INTERNATIONAL CIVIL AVIATION ORGANIZATION

A UN SPECIALIZED AGENCY

# Coordination of Aeronautical Frequencies

For the PRIDA Workshop 25-27 April in Zanzibar, Tanzania

> Loftur Jónasson Chief - CNS and Spectrum International Civil Aviation Organization (ICAO)

#### STATUS OF ITU RADIO REGULATIONS AND ICAO SARPS

#### Radio Regulations

Mandatory clauses used in

- Articles,
- Appendices and
- ITU WRC Resolutions Obligatory in Volume 3 of RR and referenced in Volume 1 and 2 of RR

#### **ITU Recommendations**

Part of RR but no obligatory

#### ITU Standards

published in ITU-R or ITU –T specification documents

Except for the very few instances where an ITU-R Recommendation is incorporated in the Radio Regulations, included in Volume 4 of the Radio Regulations and compliance is mandatory.

#### ICAO Annex 10

Standards and Recommended Practices (SARPs) for Aeronautical Telecommunications

Article 38 of the ICAO Convention imposes an obligation to Contracting States, requiring them to notify the Organization of any differences between their national regulations and practices and the International Standards contained in the Annex

#### RELATIONSHIP BETWEEN ITU RADIO REGULATIONS AND OTHER MATERIAL AND ICAO SARPS

The Radio Regulations	ICAO SARPs - Annex 10
<ul> <li>ensure interference-free operations of radiocommunication systems and provide ITU Member States with equitable access to the radio spectrum.</li> <li>supplement the ITU Constitution and Convention and form the core of the international framework for: <ul> <li>management of the radio frequency spectrum,</li> <li>protection of existing radio services, and</li> <li>enabling the introduction of new and enhanced services</li> </ul> </li> </ul>	<ul> <li>ensure the safety and regularity of air navigation.</li> <li>specify interface and performance standards for internationally agreed aeronautical systems.</li> <li>contain procedures for regular and emergency communications that are specifically developed for aviation purposes, taking account of the operational conditions.</li> <li>These procedures supplement the basic requirements of the Radio Regulations for procedures in aeronautical communications.</li> </ul>

• The Radio Regulations and ICAO SARPs together, form a complementary set of regulatory provisions without any overlap.

CAO

• The Radio Regulations must evolve within the general telecommunications environment with its many and diverse users of the radio frequency spectrum, while the ICAO SARPs respond to the operational safety aspects of air navigation and are developed and agreed by aviation within the ICAO organizational framework.

#### **FREQUENCY COORDINATION AND REGISTRATION**

#### **ITU framework**

frequency assignments	<ul> <li>Is performed in accordance with procedures in the RR</li> <li>Provide international protection of the assignment</li> <li>Take place through the radio regulator authorities in each country</li> </ul>
Frequency registration	in the Master International Frequency Register (MIFR)

#### **ICAO framework**

The coordination of frequency assignments ICAO Doc 9718 Vol II	<ul> <li>Is undertaken by ICAO through ICAO regional offices         <ul> <li>To support this coordination, ICAO has developed</li> <li>frequency assignment planning criteria</li> <li>A global frequency assignment plan</li> </ul> </li> <li>Take place in most cases with the national civil aviation and/or radio regulatory authorities</li> </ul>
Frequency registration	Many of aeronautical frequency assignment tend to be recorded only in national registers or in the ICAO regional air navigation plans.

#### FREQUENCY COORDINATION AND REGISTRATION (continued) Reference material from an aeronautical perspective

	Allocations	Allotment	Assignment
Distribution to	Services	Areas or States	Stations
Reference documents/ tools relevant	ITU Radio Regulations National regulations	<ul><li>National regulations</li><li>Regional agreements</li></ul>	<ul> <li>National regulations</li> </ul>
to aviation community		<ul> <li>Regional frequency allotment tables in ICAO Doc 9718 Volume II</li> <li>Regional Air Navigation Plans</li> </ul>	<ul> <li>Frequency Finder frequency assignment coordination software used by ICAO Regional Offices for coordination of COM and NAV frequencies</li> </ul>

Note. - the table is not comprehensive, other references may also apply, depending on your State

ICA0

#### **ICAO Doc 9718**

#### Handbook on Radio Frequency Spectrum Requirements for Civil Aviation

#### Vol. I - ICAO Spectrum Strategy and Policies Vol. II - Frequency Assignment Planning

Doc 9718 and other relevant material can be downloaded, free of charge, from the FSMP website (Documents section) at:

#### http://www.icao.int/safety/fsmp

- The latest Edition of Doc 9718 Volume I, second edition + recent updates,
  - is now available on FSMP website...
- Volume II has also recently been updated, second edition 2022

**Doc 9718 Volume I** Spectrum Strategy and Policies

## **Overall ICAO Spectrum Policy** (approved by Council)

- ICAO Spectrum Strategy
  - Long term spectrum use of current and future radio systems
- ICAO Spectrum Policy Statements
  - Specific actions to assist in meeting the Strategic Objectives
- ICAO Position for future WRC's
  - Medium and long term availability of spectrum for aviation

## Doc 9718 Volume II Frequency assignment planning criteria for aeronautical radio communication and navigation systems

Published for the first time in 2013, and Updated in 2017 and 2022

Provides globally harmonized frequency assignment planning criteria and guidance material to support the application of SARPs in Annex 10, Vol. V

- Developed in conjunction with the revisions to Annex 10, Vol. V
- Developed by FSMP (previously ACP Working Group F) and NSP
- Implementation through Regional Air Navigation Agreement by PIRG
- Frequency Assignment Planning criteria is used by the ICAO Frequency Assignment Planning software: Frequency Finder (FF)

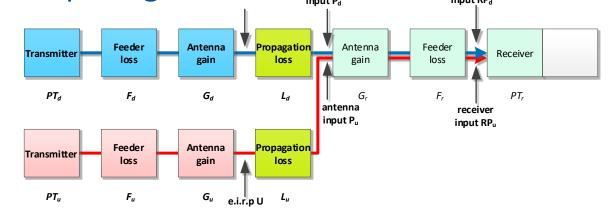
### Doc 9718 Volume II Frequency assignment planning criteria for aeronautical radio communication and navigation systems

nethodology for compatibility ical VHF air-ground radio	Communications	00 VHF band (#8)	1 m 300 MHz	600 MHz 600 MHz 800 MHz 1 000 MHz
C	Communications	3 kn	1	G
cation systems operating in the .975–137 MHz		, EPIRB/ELT		30
nt landing system (ILS)		× ×		IRIDI
directional range (VOR)		Air-ground voice/data		LDACS
measuring equipment (DME)	Navigation	Localizer/	Clide noth	DME
ased augmentation system (GBAS)		VOR/GBAS	Gide path	
ר ו ר	nt landing system (ILS) directional range (VOR) measuring equipment (DME)	nt landing system (ILS) directional range (VOR) measuring equipment (DME) Navigation	nt landing system (ILS) directional range (VOR) measuring equipment (DME) Navigation	nt landing system (ILS) directional range (VOR) neasuring equipment (DME) Navigation

#### Chapter 1 (1) General methodology

**General methodology for compatibility analysis** 

- General model for compatibility assessment
- Based on:
  - Protection of desired signal at receiver input
  - Not to exceed maximum permissible distortion of receiver output signal e.ir.p D antenna input Pd input RPd





#### Chapter 2 (1)

ICAO

Frequency assignment planning criteria for VHF air-ground communication systems

#### General flow of Aircraft Operations

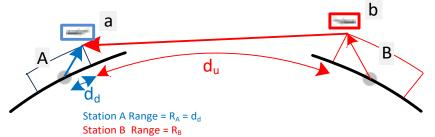
Pre de	parture	Departure	En route	Arrival	Post a	arrival
Aerodrome C	ontrol Service	Approach Control Service	Area Control Service	Approach Control Service	Aerodrome C	ontrol Service
AS	TWR	ΑΡΡ	ACC	ΑΡΡ	TWR	AS
Ground/ Aerodrome surface Aerodrome A	Aerodrome control tower / aerodrome control	Approach Control Service (departure)	En-route	Approach Control Service (arrival)	Aerodrome control tower / aerodrome control	Ground/ Aerodrome surface (AS)

#### Chapter 2 (2)

Frequency assignment planning criteria for VHF air-ground communication systems

Interference model (co-frequency separation)

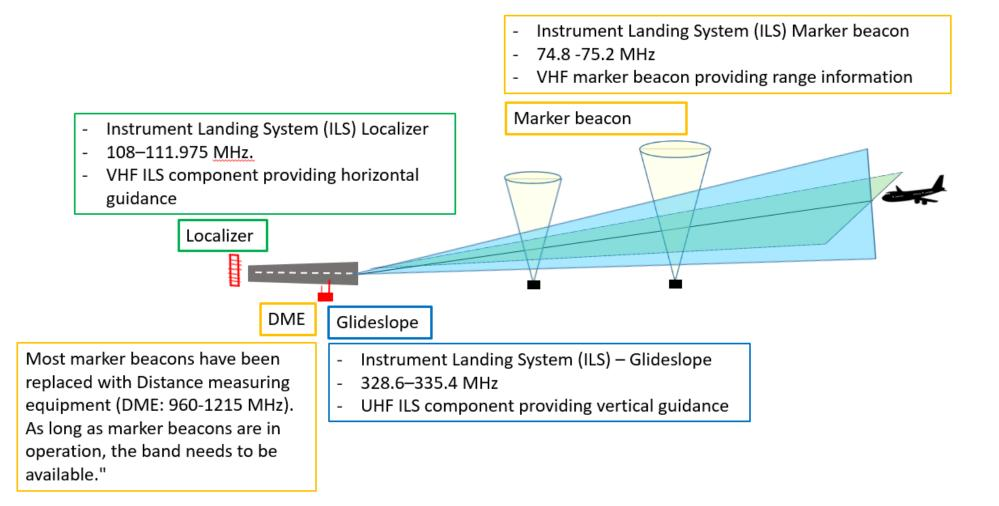
- Conforms to the general methodology in Chapter 1
- Model for establishing separation distances to prevent airto-air interference:



• Minimum separation between stations A and B:

Range A + Radio horizon A + Radio Horizon B + Range B

#### **Chapter 3 (1) - Instrument Landing System (ILS)**

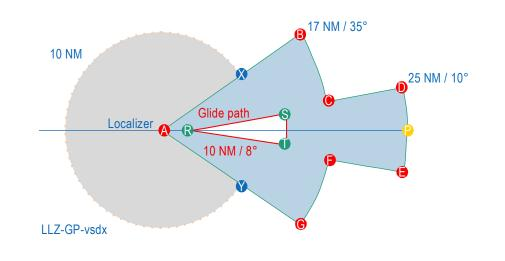


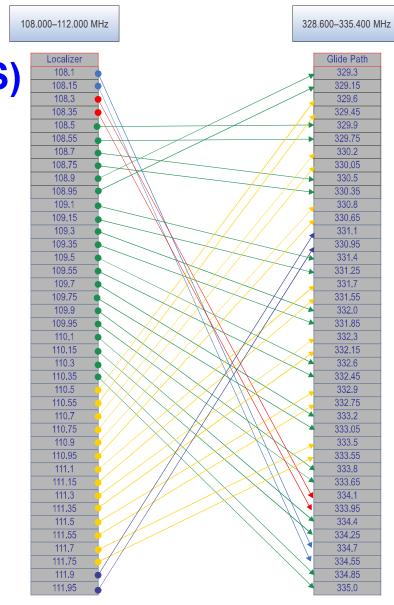
ICAO

#### **Chapter 3(2) - Instrument Landing System (ILS)**

Methodology and examples for calculation of separation distances for:

- Localisers (108-112 MHz)
- Glidepath (328.6-335.4 MHz)
- Localisers versus VOR and GBAS VDB

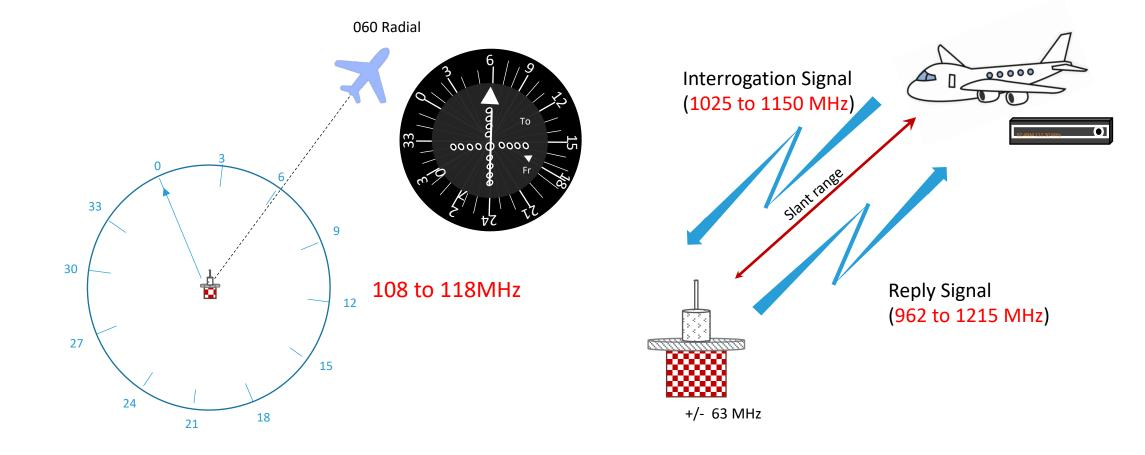




15



## Chapter 4 (1) - VHF Omnidirectional Range (VOR)/ Chapter 5 (2) - Distance measuring Equipment (DME)



VHF Omnidirectional Range (VOR)

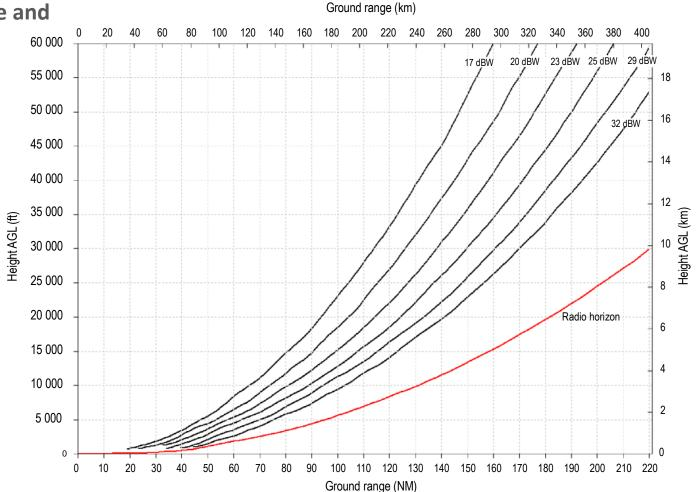
💓 ICAO

Distance Measuring Equipment (DME)

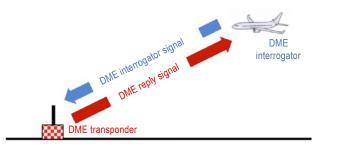
## Chapter 4 (2) – VHF Omnidirectional Range (VOR)

Methodology and examples for calculation of range and separation distances for: 60.0

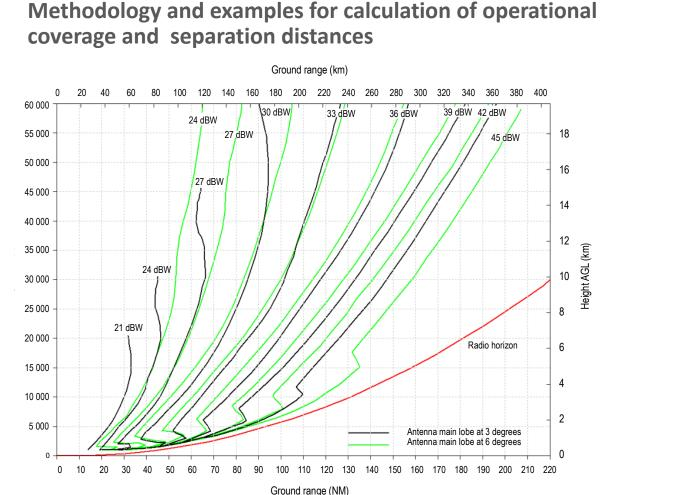
- VOR (108-117.975 MHz)
  - ✓ Associated with DME
  - ✓ Operating in the band 108 112 MHz
- VOR versus Localizers
- VOR versus GBAS

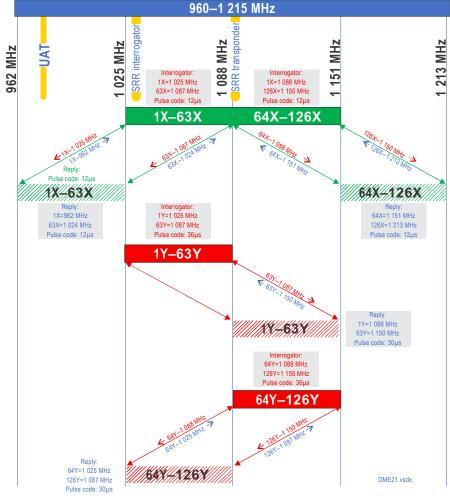


붉 ICAO

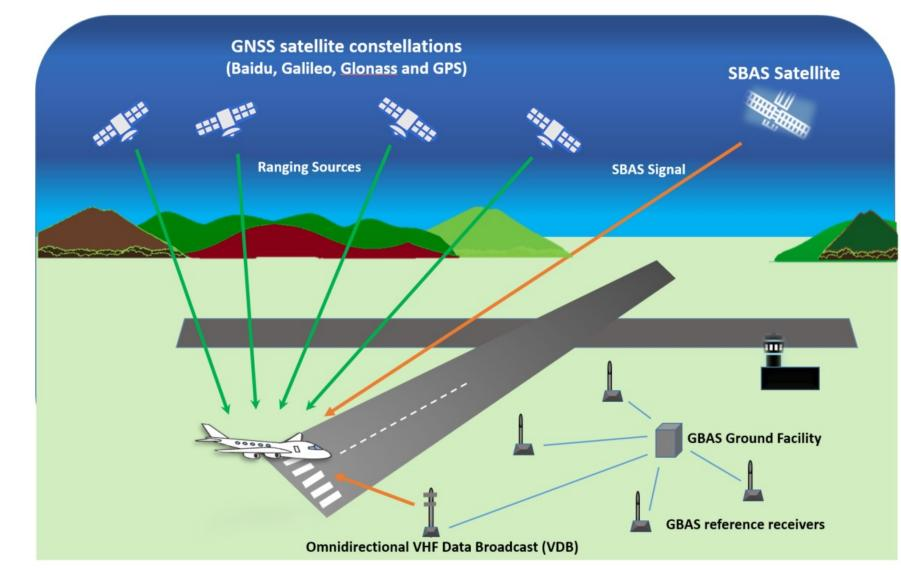


#### Chapter 5 (2)– Distance Measuring Equipment (DME), 960 – 1215 MHz

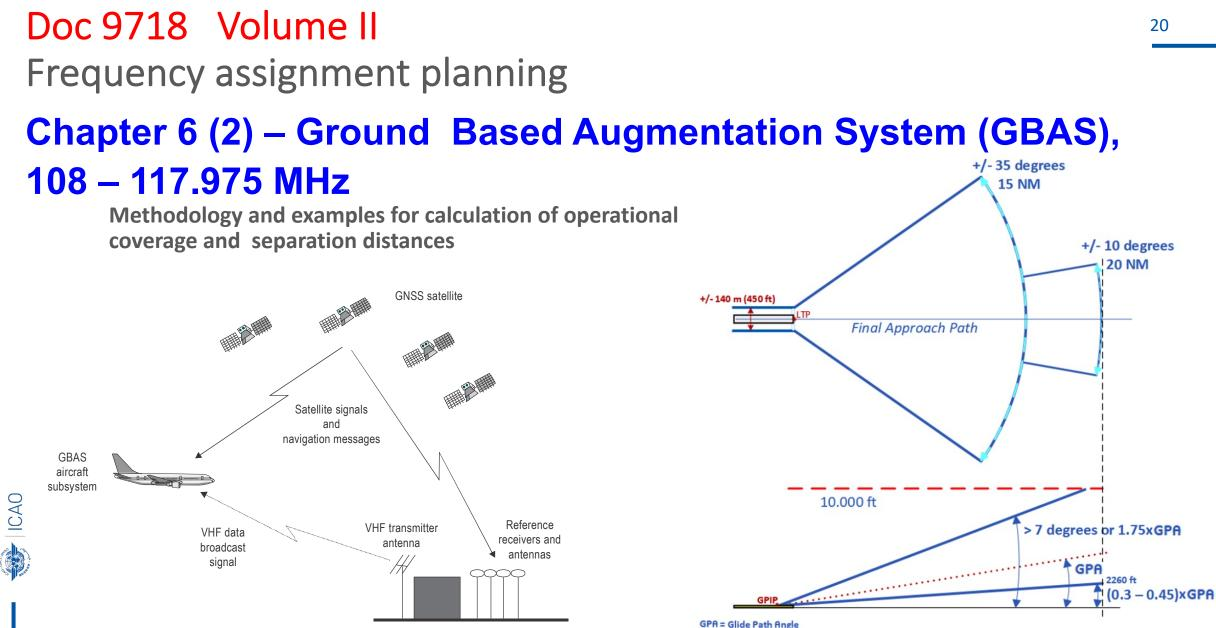




## Chapter 6 (1) – Ground Based Augmentation System (GBAS), 19 108 – 117.975 MHz



ICAO



GBAS ground subsystem

LTP = Landing Threshold Point GPIP = Glide Path Intersection Point

#### ICAO Coordination and Assignment procedures for VHF aeronautical mobile (route) services (AM(R)S) (117.975-137 MHz)

Aeronautical Service	Frequency	Systems	
Navigation	108–117.975 MHz	ILS localizer, VOR, GBAS	
Communications	117.975–137 MHz	Air-ground and air-air communications (VHF voice and data)	

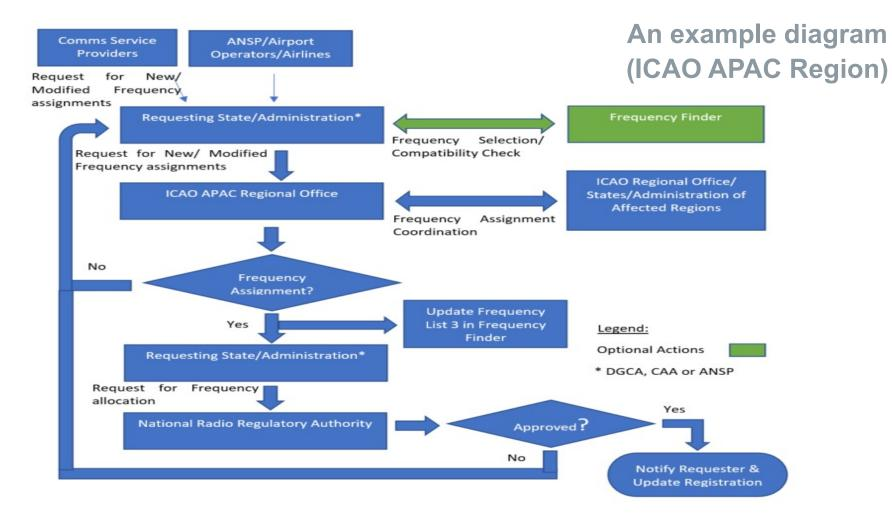


#### ICAO Coordination and Assignment procedures for VHF aeronautical mobile (route) services (AM(R)S) (117.975-137 MHz)

- ICAO Regional Offices continue to maintain its frequency selection and coordination role (especially inter-regional coordination role), which includes the maintenance and promulgation of Frequency List No. 3 (Aeronautical Communication facilities in the VHF Frequency Bands from 117.975 to 137 MHz).
- The latest information is available for States (DGCAs, CAAs and ANSPs) on each Regional office's website or the website through Frequency Finder (frequency management tool developed and managed by ICAO)
- To facilitate the final coordination performed by the Regional Office, States/Administrations are encouraged to use the ICAO's Frequency Finder to select their proposed frequencies and perform compatibility checks before submitting their requests to the Regional Office.
- Upon receipt of the requests, the Regional Office will use the Frequency Finder to perform similar compatibility checks and frequency selection, if required. When a proposed/selected frequency may affect other air navigation regions, the Regional Office will coordinate with the respective Regional Offices or States of the affected regions.

Note.- Frequency Finder is the ICAO aeronautical radio frequency management tool for VHF COM and NAV frequency assignments.

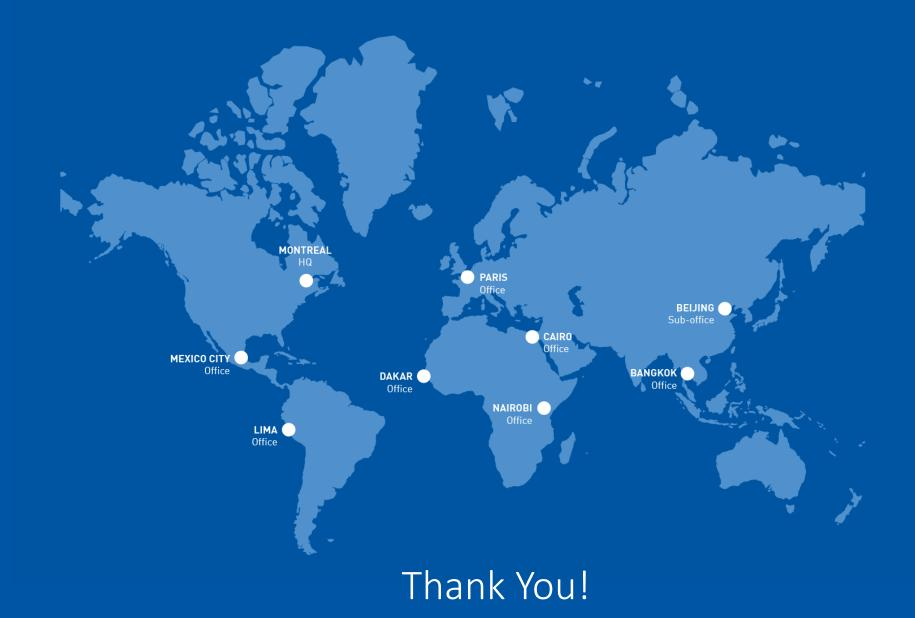
#### ICAO Coordination and Assignment procedures for VHF aeronautical mobile (route) services (AM(R)S) (117.975-137 MHz)



#### Doc 9718 Volume II Frequency assignment planning Future work

- The 2022 update added material on radionavigation systems (ILS, VOR, DME and GBAS), as developed with the help of NSP. Editorial update of this material is planned in the near future
- Future work will concentrate on refining the existing criteria and adding criteria for systems such as LDACS
- The Handbook and other relevant material can be downloaded from the FSMP website (Repository section) at <u>http://www.icao.int/safety/fsmp</u>





More information: Frequency Spectrum Management Panel (FSMP) https://www.icao.int/safety/FSMP